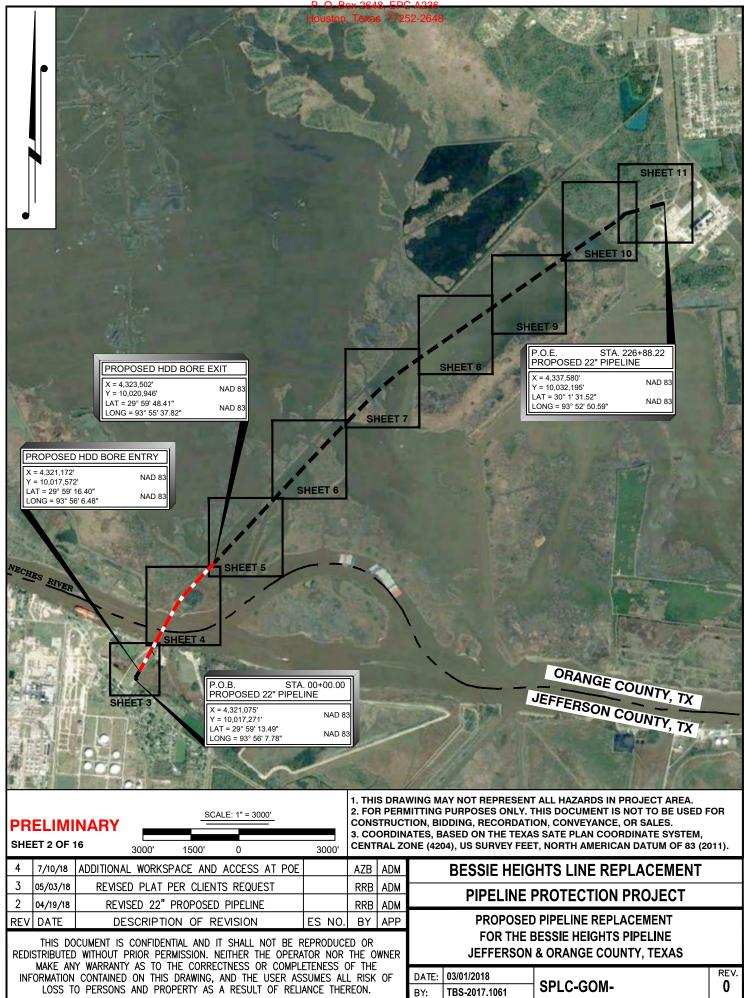
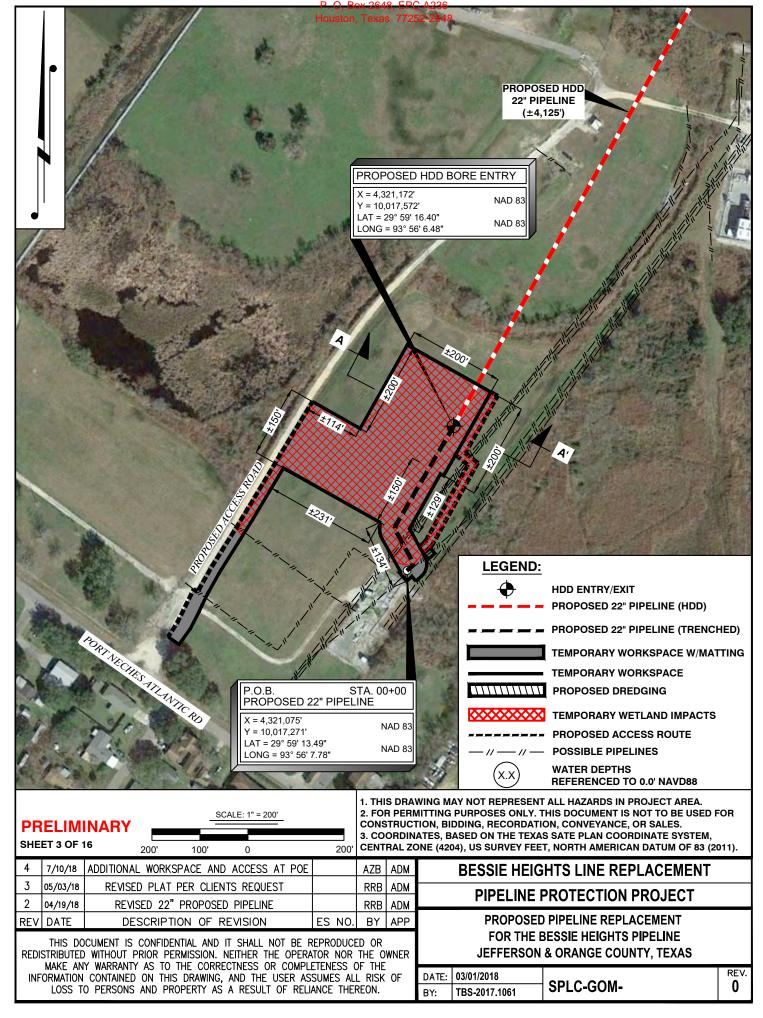
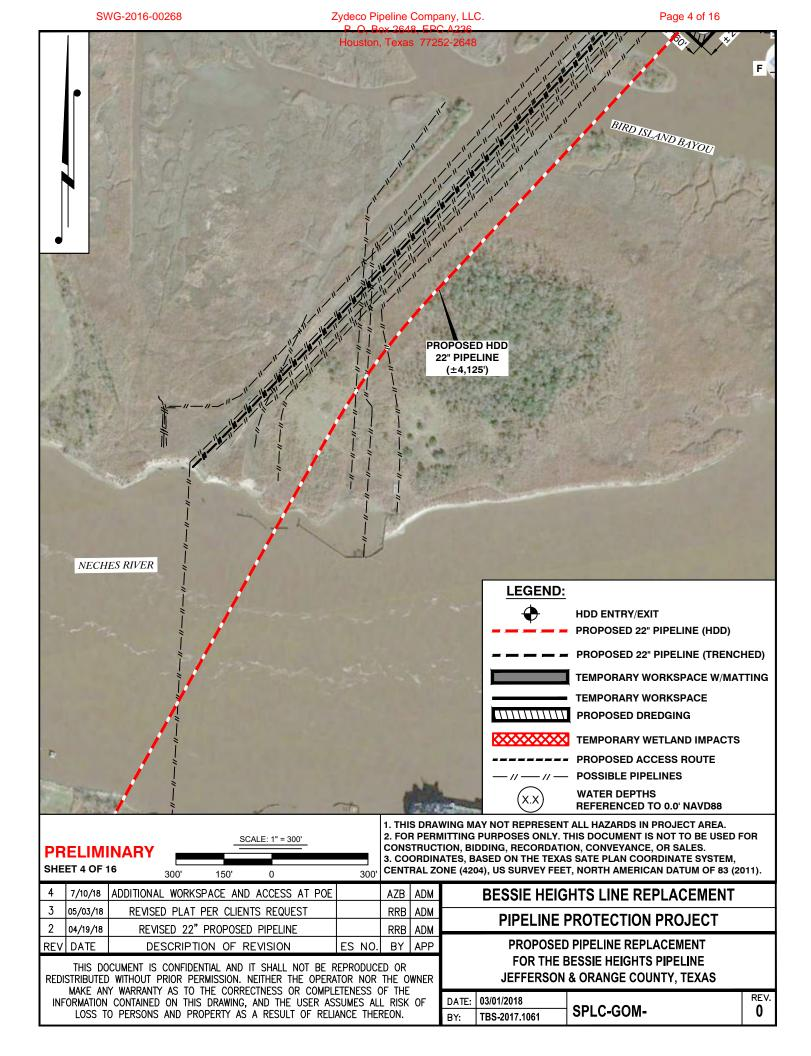
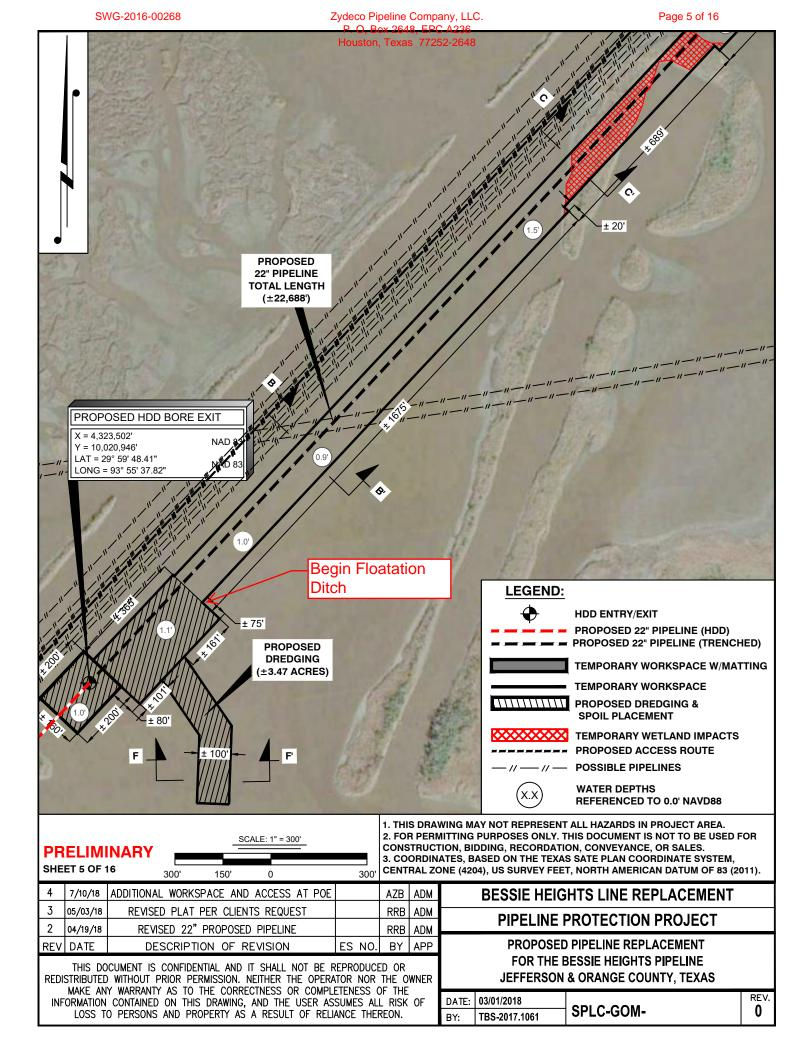


Page 2 of 16

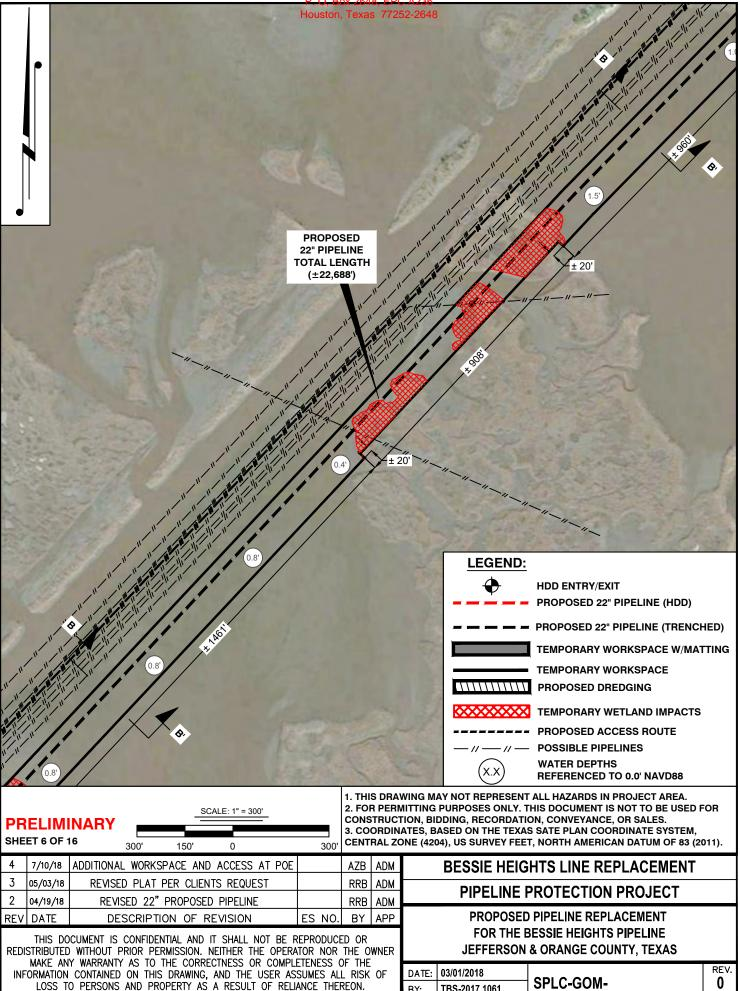








Page 6 of 16



TBS 2017 1061


BY:

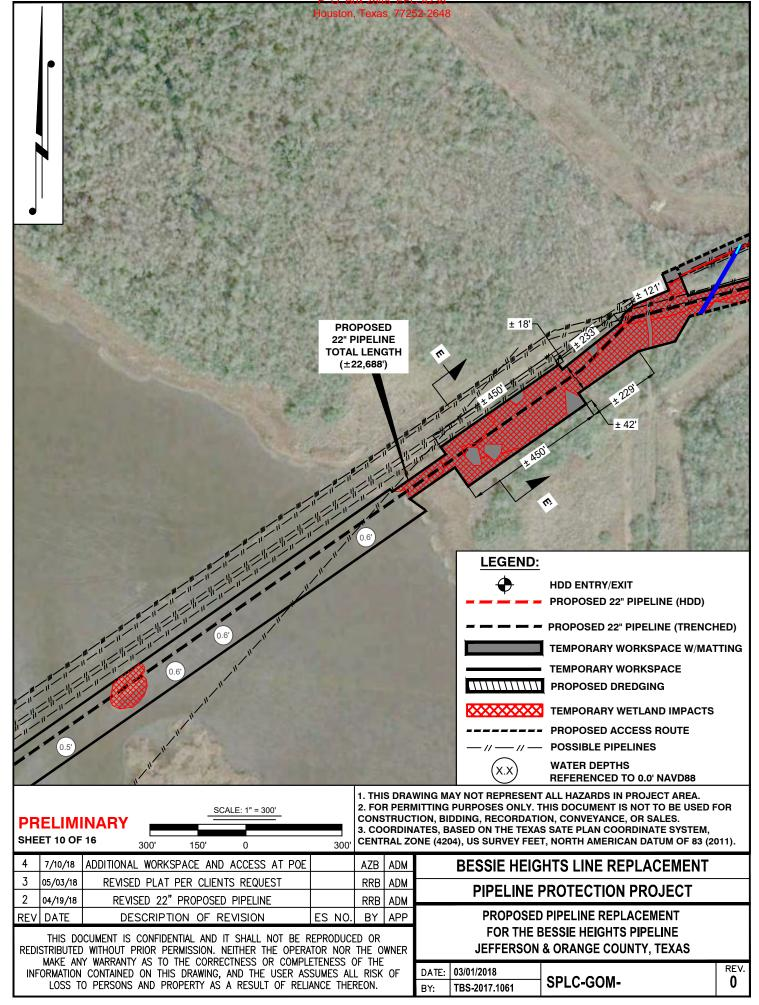
			POR	ox 2648 EPC	24236
			A STATE OF A	PROPO 22" PIPE TOTAL LI (±22,6	SED ELINE NGTH 889)
		± 20'	N.		LEGEND:
SHEE	T 7 OF 1	300 150 0	300'	2. FOR PERM CONSTRUCT 3. COORDIN CENTRAL ZO	WING MAY NOT REPRESENT ALL HAZARDS IN PROJECT AREA. MITTING PURPOSES ONLY. THIS DOCUMENT IS NOT TO BE USED FOR ION, BIDDING, RECORDATION, CONVEYANCE, OR SALES. ATES, BASED ON THE TEXAS SATE PLAN COORDINATE SYSTEM, DNE (4204), US SURVEY FEET, NORTH AMERICAN DATUM OF 83 (2011).
		ADDITIONAL WORKSPACE AND ACCESS AT POE		AZB ADM	BESSIE HEIGHTS LINE REPLACEMENT
	05/03/18	REVISED PLAT PER CLIENTS REQUEST		RRB ADM	PIPELINE PROTECTION PROJECT
2 0	04/19/18	REVISED 22" PROPOSED PIPELINE		RRB ADM	
REV		DESCRIPTION OF REVISION	ES NO.	1 1	PROPOSED PIPELINE REPLACEMENT
REDIS	This doo Tributed	CUMENT IS CONFIDENTIAL AND IT SHALL NOT BE F WITHOUT PRIOR PERMISSION. NEITHER THE OPER/	REPRODUCI	ED OR THE OWNER	FOR THE BESSIE HEIGHTS PIPELINE JEFFERSON & ORANGE COUNTY, TEXAS
	RMATION	Y WARRANTY AS TO THE CORRECTNESS OR COMPL CONTAINED ON THIS DRAWING, AND THE USER AS) PERSONS AND PROPERTY AS A RESULT OF RELI	SUMES AL	L RISK OF	DATE: 03/01/2018 REV. BY: TBS-2017.1061 SPLC-GOM- 0

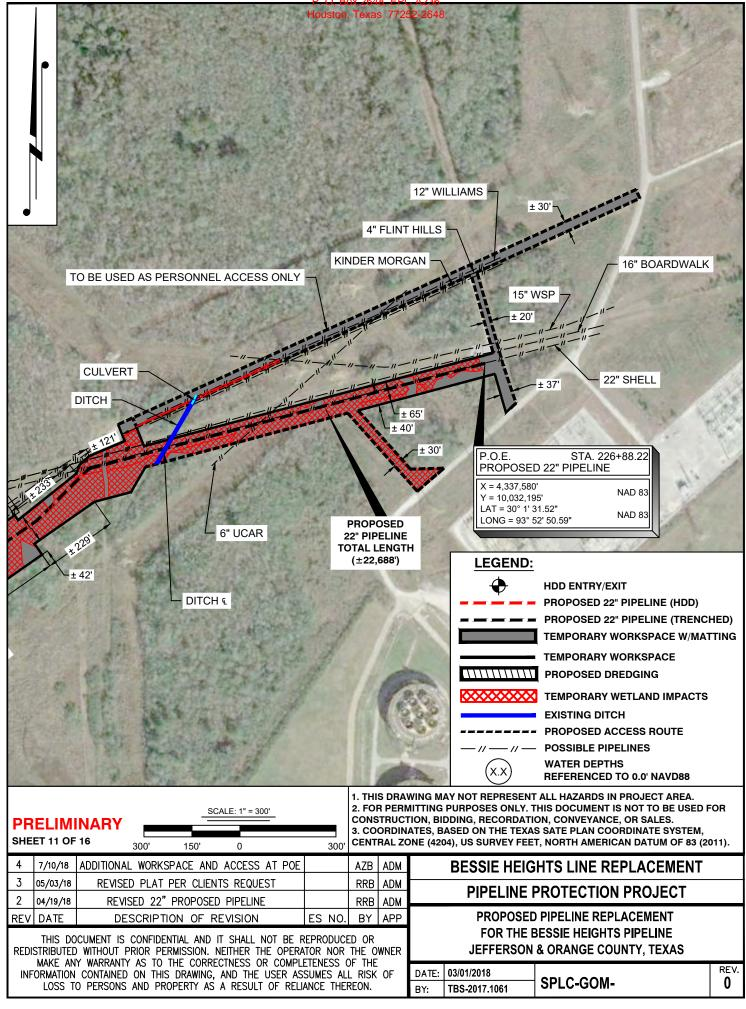
SWG-2016-00268	Zydeco Pi				Page 8 of 16					
	P.O, B Houston	o x 264 , Texa:	о, <u>с</u> , с	52-2648	State of the second state of the					
- 10 - 30 J	II II II				14 - C. 200 - 1/-					
•	IN IN IN				No.					
	,11				No No No					
N N N					No N					
N N N										
in the second second		2	22" PI	POSED IPELINE LENGTH						
u u u				2,688')						
				M - N						
N N N N			W N							
un un					0.					
W W	M N			1.2'	and the second second					
N N N				/	and the second second					
No No No No		-	/							
	11	/			A COLOR DO NOT THE OWNER					
	1.1				and the second s					
	/				and the second second					
					and the second s					
					and the second sec					
		8			_					
				•	HDD ENTRY/EXIT PROPOSED 22" PIPELINE (HDD)					
1					PROPOSED 22" PIPELINE (TRENCHED)					
1.2					TEMPORARY WORKSPACE W/MATTING					
				- 11	TEMPORARY WORKSPACE					
the second s					PROPOSED DREDGING					
A CONTRACTOR OF					X TEMPORARY WETLAND IMPACTS					
and the second se					PROPOSED ACCESS ROUTE POSSIBLE PIPELINES					
1 1 1 1 1 1 1				$ \frac{-\pi}{x} $	WATER DEPTHS					
	A - 1 - 3	1 THI			REFERENCED TO 0.0' NAVD88					
		1. THIS DRAWING MAY NOT REPRESENT ALL HAZARDS IN PROJECT AREA. 2. FOR PERMITTING PURPOSES ONLY. THIS DOCUMENT IS NOT TO BE USED FOR CONSTRUCTION, BIDDING, RECORDATION, CONVEYANCE, OR SALES.								
PRELIMINARY SHEET 8 OF 16 300' 150'	300'	3. COORDINATES, BASED ON THE TEXAS SATE PLAN COORDINATE SYSTEM, CENTRAL ZONE (4204), US SURVEY FEET, NORTH AMERICAN DATUM OF 83 (2011).								
4 7/10/18 ADDITIONAL WORKSPACE AND ACCESS AT PC		AZB	ADM							
3 05/03/18 REVISED PLAT PER CLIENTS REQUEST		RRB	ADM		E PROTECTION PROJECT					
2 04/19/18 REVISED 22" PROPOSED PIPELINE		RRB	ADM		E PROTECTION PROJECT					
REV DATE DESCRIPTION OF REVISION THIS DOCUMENT IS CONFIDENTIAL AND IT SHALL NOT BE	ES NO.		APP		E BESSIE HEIGHTS PIPELINE					

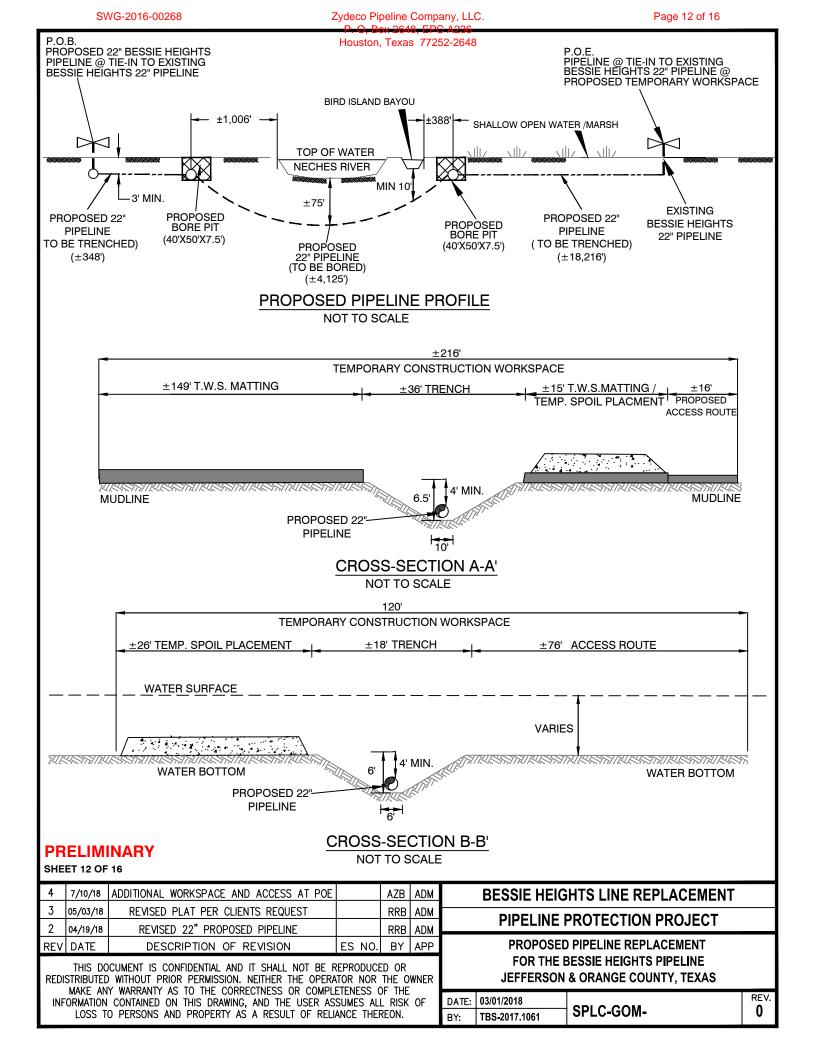
THIS DOCUMENT IS CONFIDENTIAL AND IT SHALL NOT BE REPRODUCED OR REDISTRIBUTED WITHOUT PRIOR PERMISSION. NEITHER THE OPERATOR NOR THE OWNER MAKE ANY WARRANTY AS TO THE CORRECTNESS OR COMPLETENESS OF THE INFORMATION CONTAINED ON THIS DRAWING, AND THE USER ASSUMES ALL RISK OF LOSS TO PERSONS AND PROPERTY AS A RESULT OF RELIANCE THEREON.

JEFFERSON & ORANGE COUNTY, TEXAS DATE: 03/01/2018 SPLC-GOM-TBS-2017-1061 BY:



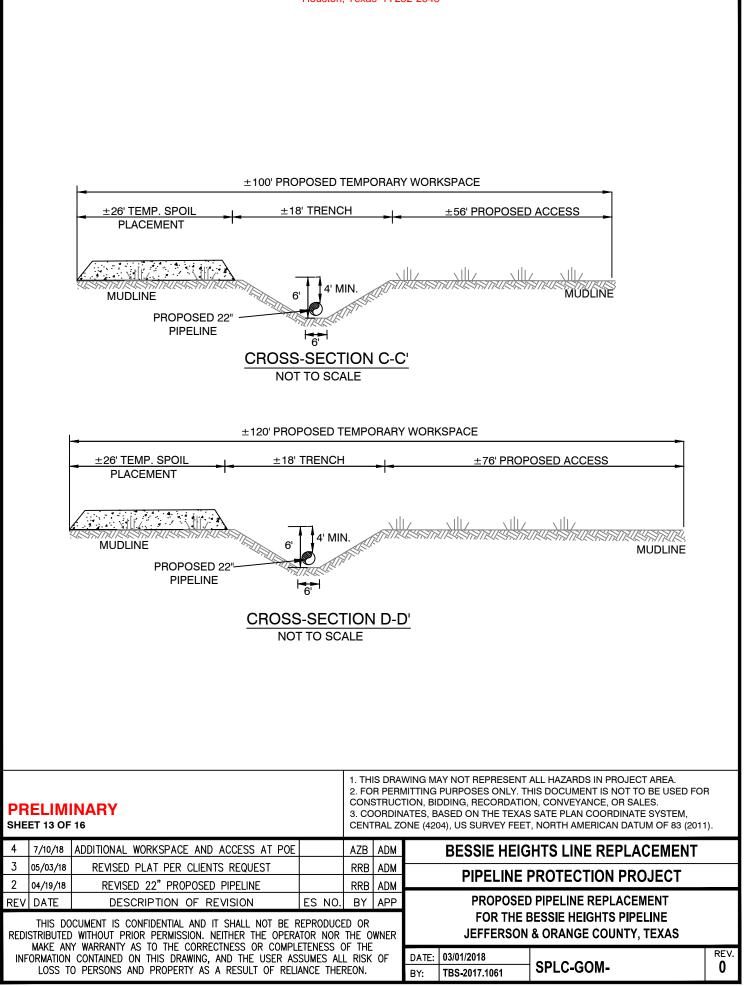


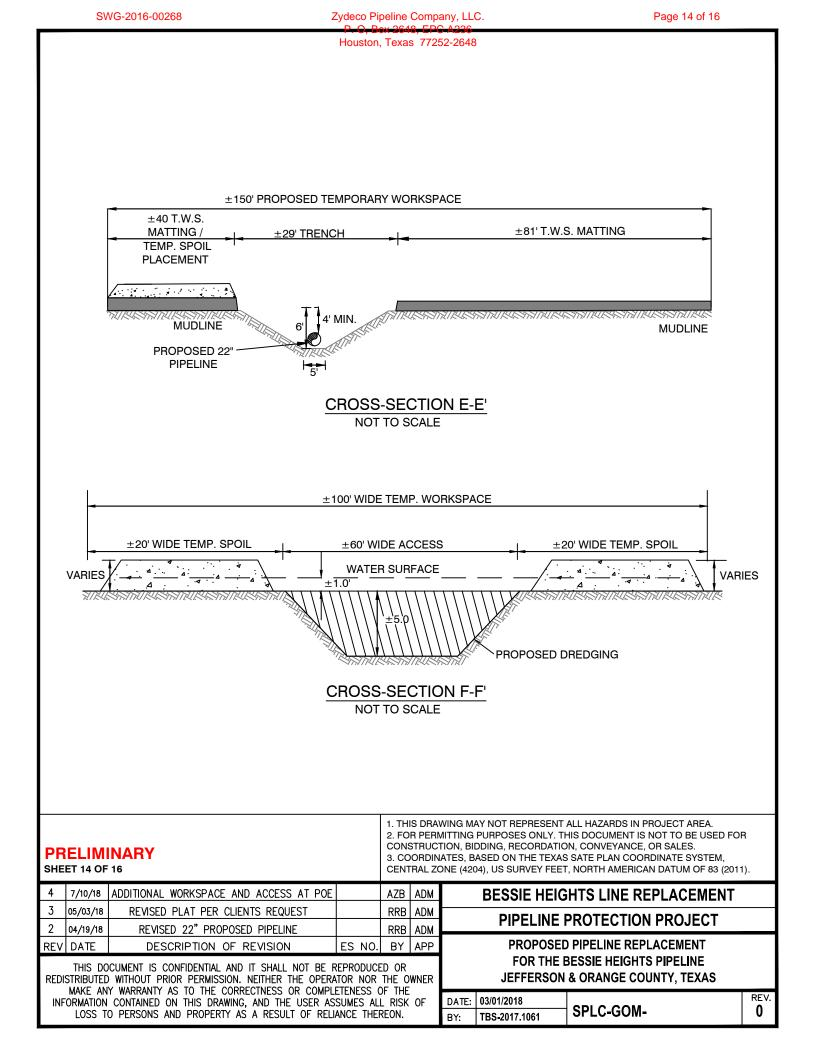


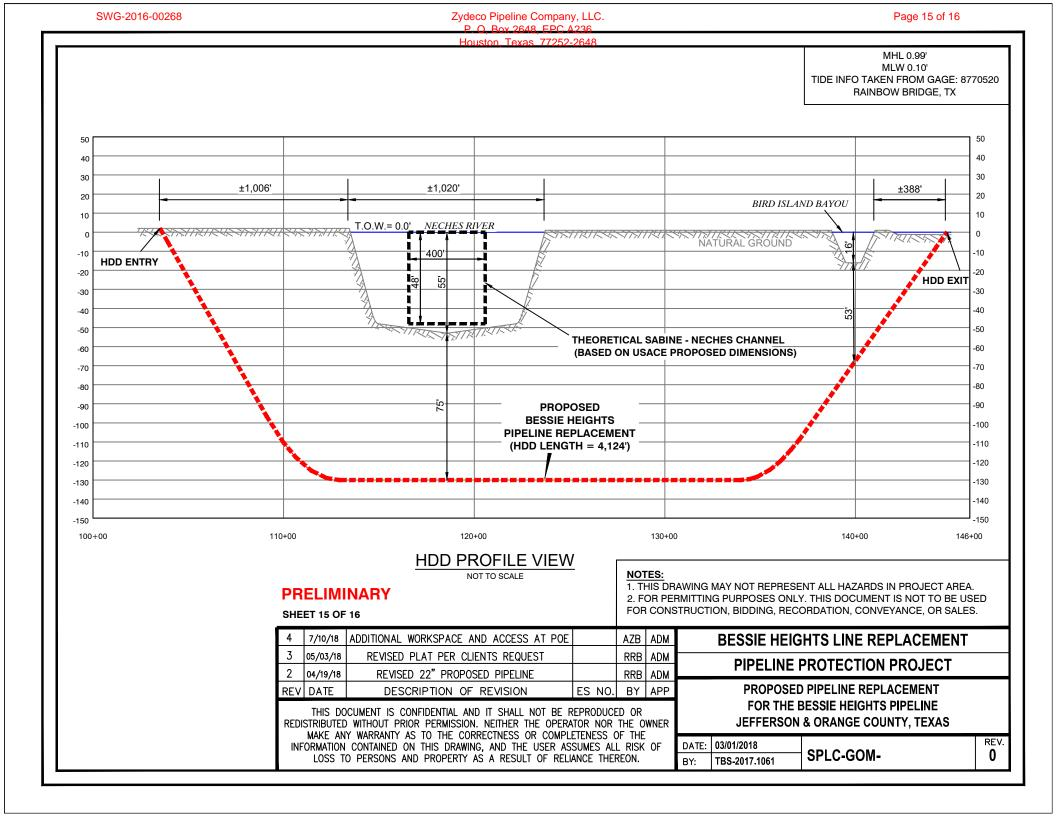


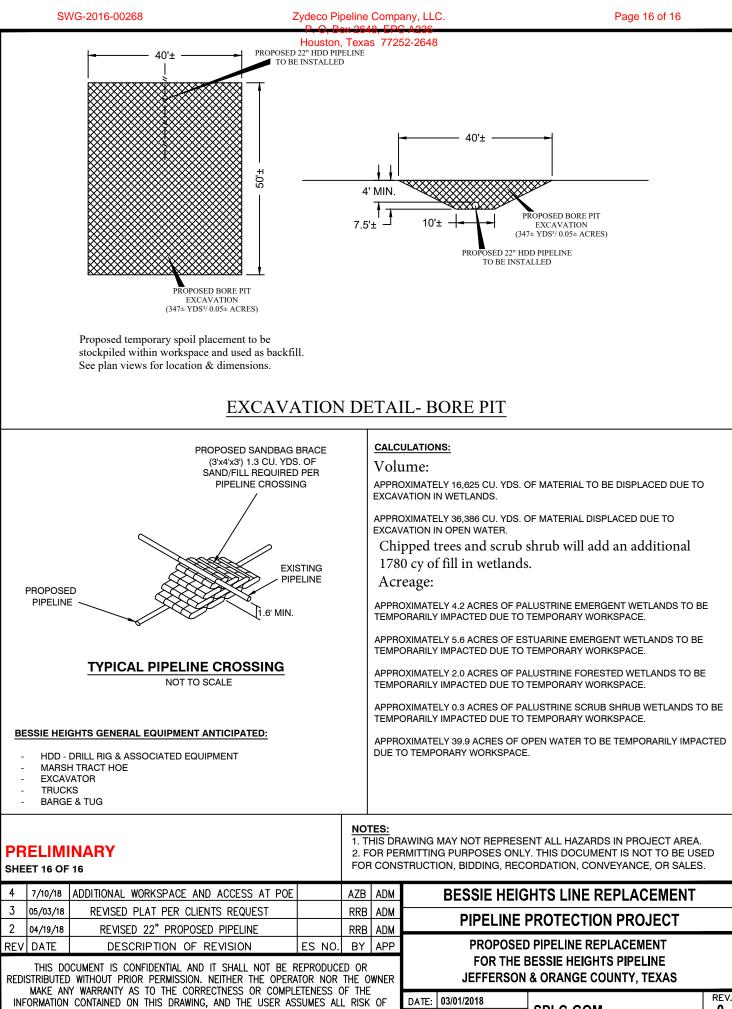


Zydeco Pipeline Company, LLC.









LOSS TO PERSONS AND PROPERTY AS A RESULT OF RELIANCE THEREON.

0

SPLC-GOM-

TBS 2017 1061

BY: